



















# Better forecast/warning tools and techniques **Multi-Radar Multi-Sensor Overview**

Heather Grams, PhD, NSSL Research Meteorologist, WRDD













### Multi-Radar Multi-Sensor (MRMS)

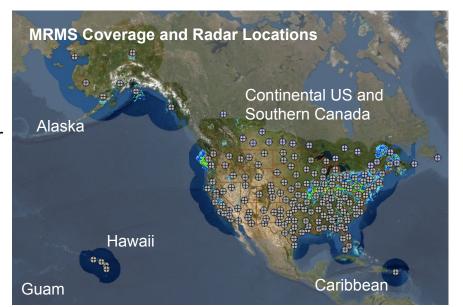
is an advanced remote sensing processing system that:

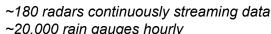
- Integrates radar, surface observations, satellite, lightning, and numerical weather prediction data into common reference grid
- Automatically generates complete seamless national 3D radar mosaic, storm attributes and multi-sensor quantitative precipitation estimates at high temporal and spatial resolution


Running operationally at NOAA/NCEP since 2014


#### **Operational Product Viewer:**

https://mrms.nssl.noaa.gov/gvs/product\_viewer/






























# **MRMS Core Research Impacts**









#### Google Scholar Mentions (peer-reviewed journals, conference presentations):

"Multi-Radar Multi-Sensor" returns 1,070 papers

















# **MRMS Product Impacts**

### Part 1: Situational Awareness

MRMS radar mosaics in nationwide decision support displays

#### **NWS**

radar.weather.gov **SAFER Hazard Dashboard** 

#### **NOAA**

nowCOAST

#### **FAA**

Flight Information System for pilots

#### DOD

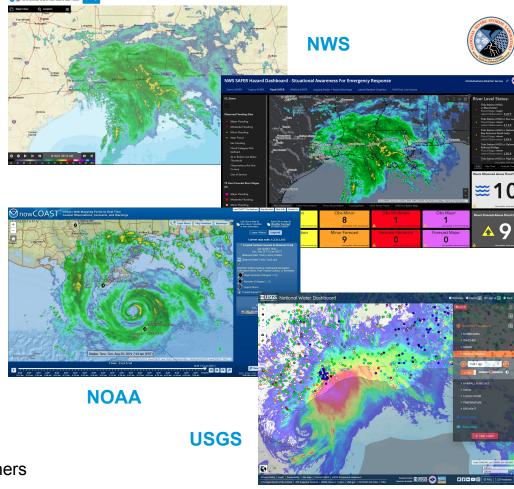
**AFW-WEBS** 

#### **USGS**

**National Water Dashboard** 

#### **Private Sector**

GR-Earth, mobile radar apps, and many others















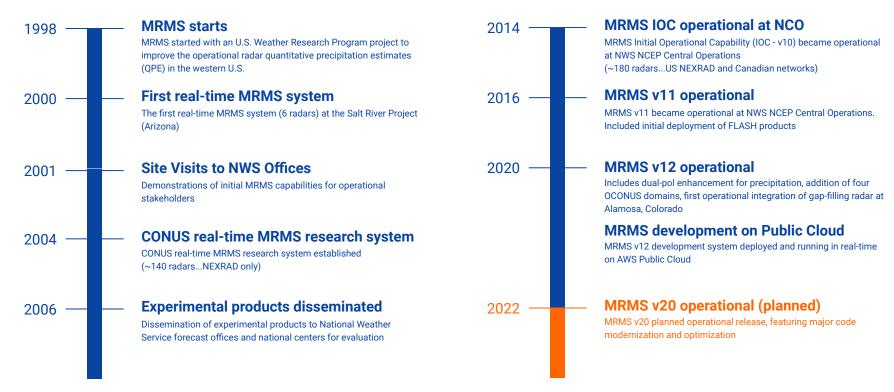






# **MRMS** History



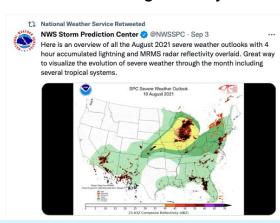




# **MRMS Product Impacts**

# Part 2: Improving Warnings and Public Messaging

- MRMS reflectivity, hail, precipitation, and FLASH products used routinely in NWS severe weather operations and public messaging
- MRMS rotation tracks used for post-event emergency response and for tornado damage surveys



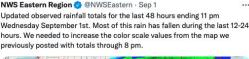


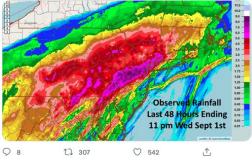




NWS Houston 3 @NWSHouston - Sep 17

**NWS Houston Office Social Media** Messaging for Tropical Storm Imelda (2019)





Northeast US Flash Flooding from Remnants of Hurricane Ida (2021)



# **MRMS Product Impacts**

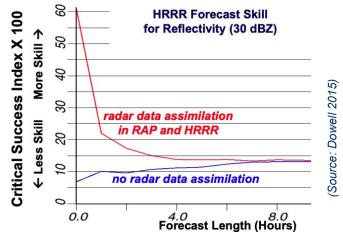
## Part 3: Improving NWP

- MRMS reflectivity and precipitation used for weather model data assimilation (e.g., WoFS and HRRR/RRFS) and verification
- MRMS precipitation used as driver for NWS National Water Model and as starting point for NWS River Forecast Center precipitation analysis
- Growing adoption within machine learning community as input for training and validation

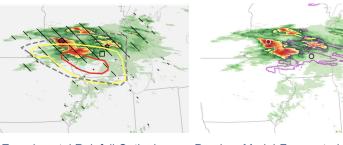
Hilburn et al. (2020) predicting MRMS radar from GOES-16 satellite using Deep Learning AI/ML

Input: GOES Ch. 13 **Desired Output (MRMS)** 

#### Impact of Radar Data Assimilation on NWP Skill



# 2021 FFaIR Experimental Product and Model Verification





Purple = Model-Forecasted Precipitation





## 当













# **Alignment with NOAA and OAR Goals**



#### NOAA R&D Vision Areas 2020-2026

OAR Strategic Goals		Vision Area 1: Reducing societal impacts from hazardous weather and other phenomena	Vision Area 2: Sustainable use and stewardship of ocean/coastal resources	Vision Area 3: Robust and effective research, development, and transition enterprise
Goal 3: Make Forecasts Better	<b>3.1</b> Develop interdisciplinary Earth system models	MRMS serves as a key data		
	3.2 Tools and Processes to forecast high-impact weather and water events	as ve	verification input and a verification resource for development of atmospheric and	
	3.3 Transition science that meets users' current and future needs	hy	/drologic forecast systems	<b>✓</b>
Goal 4: Drive Innovative Science	<b>4.1</b> Reinforce a culture of innovation and adaptability		RMS is a platform for rapid tegration of new observations	
	<b>4.2</b> Invest in high-risk, high-reward science	wi su	th a proven track record of accessful transitions of new	
	<b>4.3</b> Accelerate the delivery of mission-ready, next-gen science		cience into operational nvironments	



# Alignment with NWS Strategic Goals and Science Areas





**NWS Strategic Plan Objectives 2.4 & 2.5 - Integrated Observations** 

Supports consistent and continuously updating guidance across all NWS
 Offices using integration of best available observing systems

NWS Strategic Plan Objectives 2.10 & 2.11 - Research to Operation/Operations to Research (R2O/O2R)

 Use of testbeds to evaluate new techniques and algorithm improvements with NWS operational users, and close coordination with NWS/NCO to streamline transition of new versions of MRMS into operations

**Cloud** - The MRMS team at NSSL are leaders within NOAA to fully embrace transitioning R&D efforts to the cloud to accelerate the pace of R2O.

Artificial Intelligence - Multiple R&D efforts ongoing to integrate AI/ML techniques into MRMS processing, and improving AI knowledge/proficiency among the MRMS R&D team is a top strategic objective

# NOAA SCIENCE & TECHNOLOGY FOCUS AREAS





## ž











# **Key Stakeholders & Collaborative Partners**







# STORING STORING

## **Summary**

- MRMS is a critical operational resource that provides high resolution, rapidly updating, integrated radar and sensor derived decision support products for multiple agencies
- Operational products are widely used across government, private, and academic sectors for applications ranging from severe weather warning operations to improving weather forecast models to development of new machine learning tools.
- MRMS research, development, and transitions into operations align with multiple strategic areas across NOAA, OAR, and the NWS



NSSL and CIWRO researchers discussing MRMS and NWS operations with RFC forecasters (January 2020)























# Better forecast/warning tools and techniques


# **MRMS Products and Capabilities**

Steven Martinaitis, CIWRO Research Associate, WRDD













治

### **MRMS: Product Creation Process**



#### Data collection:

Active "listeners" that download data as soon as it becomes available

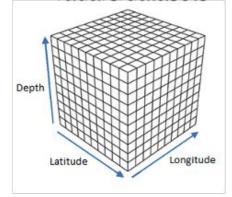


QC Immediately processes data as soon as system ingest is finished




# Interpolation & 3D Mosaic

Data is converted to regular grid and merged with other radars/datasets



#### **Derivatives**

Final products are computed from the mosaics (< 90 secs start to finish)







# **MRMS Radar Quality Control**

Mitigation of non-meteorological radar echoes:

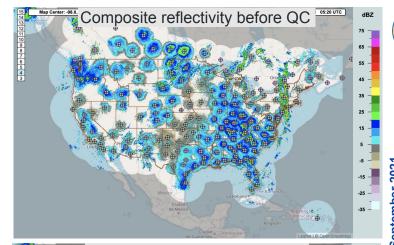
- Ground clutter (terrain, trees, buildings, etc.)
- Biological returns (birds, bats and bugs)
- Sunspikes & electronic interferences
- Wind Farms

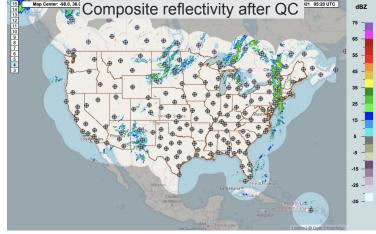
Mitigation of meteorological artifacts/influences in radar data:

- Bright banding from melting layer
- Three-body scatter spikes
- Virga and anvil overhang

Different QC measures used for different applications

Tang et al. 2014 WAF Tang et al. 2020 JTECH





















# **Gauge Quality Control**

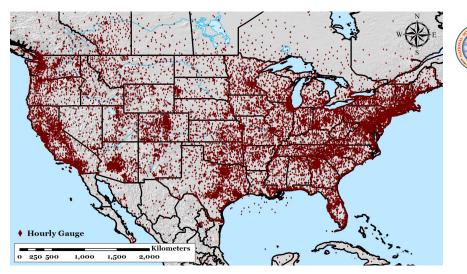
Ingest over 20,000 hourly automated gauge observations per hour across all MRMS domains

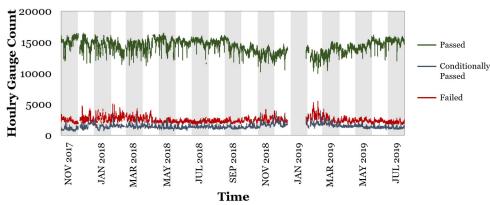
Complex decision trees leveraging radar and model data to remove erroneous observations

Average of 86% of all observations are retained per hour (Varies seasonally)

Automated gauge QC conducted in MRMS system correctly matches manual QC > 99%

Qi et al. 2016 JHM Martinaitis et al. 2021 JHM








### **MRMS Radar Mosaics**

Creation of three-dimensional. multi-radar cubes of fundamental dual-polarization radar variables at a 2-minute resolution

- Horizontal resolution of 1-km or 500-m
- 33 vertical levels

Two-dimensional multiradar mosaics of derived radar values used to drive product development within the MRMS system



**MRMS** Composite

**Hurricane Michael** 

Reflectivity from

(2018)



Zhang et al. 2016 BAMS





**Correlation Coefficient** 















## **MRMS Product Suites**



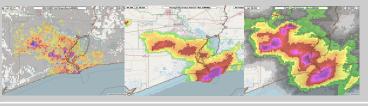





**Quantitative Precipitation Estimation (QPE)** 



**Flooded Locations and Simulated Hydrographs** (FLASH)



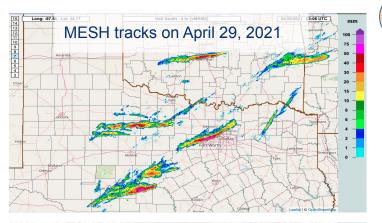
**Transportation Applications** 

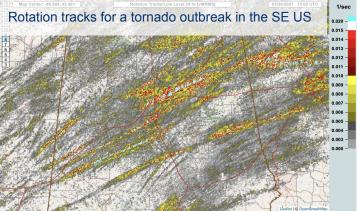




### **MRMS Severe Weather Products**

- Maximum Estimated Size of Hail (MESH) provides hail size estimation that can be expected
- Rotation Tracks indicate where rotation in storms is occurring; Strong values indicate high tornadic likelihood
- Vertically Integrated Liquid and Ice indicate the amount of liquid or ice in a storm vertically at each point and relates to rainfall/hail potential
- **Lightning Probability** is a machine learning algorithm that determines the likelihood of cloud-to-ground lightning that could occur over a given area in the next 30-60 minutes





Smith et al. 2016 BAMS





# ž

#### \_\_ -11







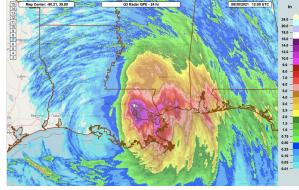




## **MRMS Precipitation Estimation Products**

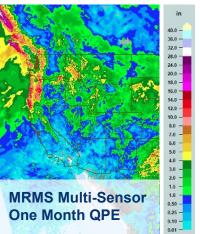


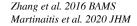
- Radar-Only QPE: Dual-polarization scheme with evaporation correction algorithm
  - Instantaneous rates
  - Accumulations from 15-min to 72-h
- Radar Quality Index (RQI) product shows best coverage of radar-based precip estimates based on radar beam height, beam blockage, and beam location with respect to the melting layer
- Multi-Sensor QPE: Leverage non-radar sources like quality-controlled gauges and short-term model forecasts to supplement radar coverage and improve QPE accuracy



24-hour Rainfall Totals from Hurricane Ida (2021)







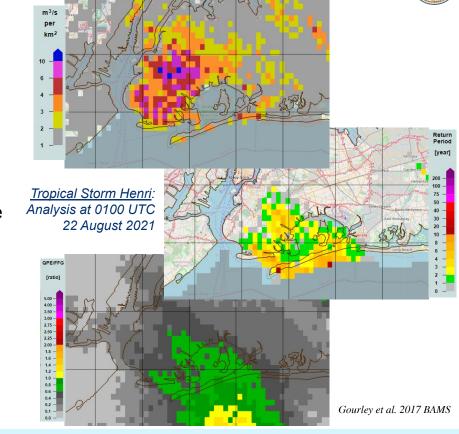


# MRMS Flooded Locations and Simulated Hydrographs

(FLASH) Products

 Unit Streamflow is based on hydrologic rainfall-runoff simulations driven by MRMS radar-only QPEs; Surface water flow is normalized to the basin area, providing standardized values to identify anomalous runoff

- QPE Average Recurrence Intervals compare observed precipitation in real-time to historic records (NOAA Atlas 14) to estimate the rarity of a rainfall event for a specific location
- QPE to Flash Flood Guidance Ratio
   indicates when rainfall can initiate out-of-bank
   flows in small creeks and streams

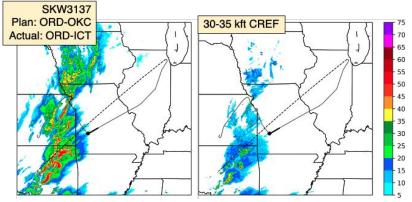


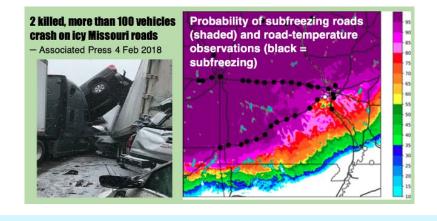


# **MRMS Transportation Products**

STORIO LA CONTRACTOR DE LA CONTRACTOR DE

- Echo Top Heights provide an estimate of storm top heights from radar, which is useful for both severe weather warning operations and aviation
- Flight-Level Composite Reflectivity
   provides derived reflectivity layers (from the
   3D mosaic) in the flight-level reference frame
   that pilots need for routing around storms
- Probability of Sub-Freezing Roads is a machine learning-based, probabilistic depiction of where freezing of roads and highways are most likely to occur





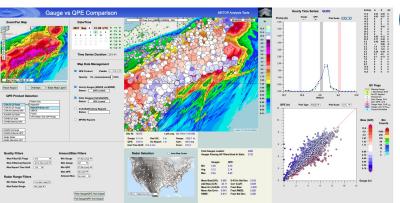


## **Product Testing/Validation**

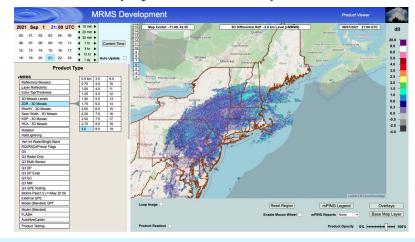
Operational and experimental MRMS are evaluated in real-time on the NSSL development system to verify product stability and quality

- Real-time products are displayed on internal web pages to allow scientists and software developers to monitor their quality
- Internal displays of products under development are made available for key external stakeholders for additional quality assurance and feedback prior to operational transition

#### Rain Gauge vs. QPE Comparisons



#### **Real-Time Display of Internal and Operational Products**





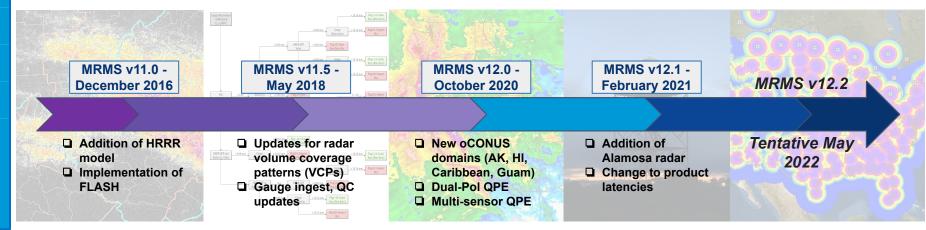






- NSSL team works directly with the NWS National Centers for Environmental Prediction (NCEP) Central Operations staff on the operational implementation for the NWS, including on-site training and interactions
- NSSL built and maintains a real time MRMS system processing environment nearly identical to the NCEP system, in addition to a second real-time system in the Cloud

#### Notable MRMS Builds over the Past Five Years

























# Better forecast/warning tools and techniques **MRMS** Development Update

Jian Zhang, PhD; NSSL Research Meteorologist; WRDD









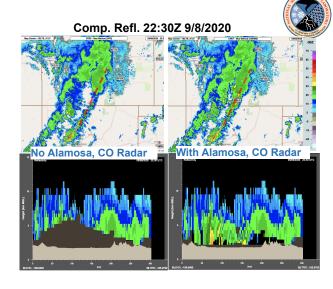




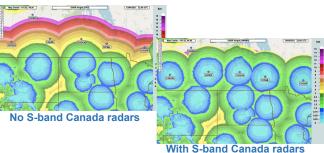
# **MRMS** Development (2016-present)

- Integration of new radars
  - S-band dual-pol Canadian radars; Alamosa, CO radar
- Radar data quality control (QC) improvements
- 3D dual-pol radar mosaic and hydrometeor classification
- Severe weather and aviation hazard warning products
- Dual-pol vertical profile of reflectivity (VPR) correction
- Dual-pol radar synthetic QPE with evaporation correction
- Gauge QC improvements
- Multi-sensor QPE
- Enhanced multisensor precipitation estimator (eMPE) prototype
- Software/system optimizations

In addition to the scientific challenges, MRMS development tries to address various data quality challenges across large domains on a 24/7 basis.



Lowest radar beam bottom height (AGL)



















# MRMS Radar QC Challenges and Solutions

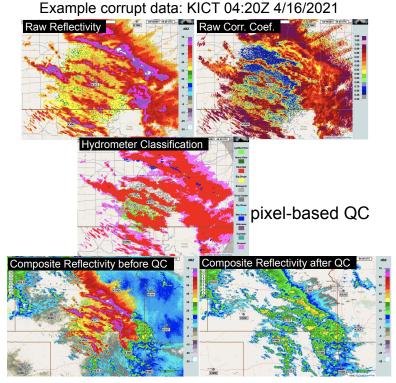


While dual-pol radar observations provided significant QC improvements over single-pol, some challenges remain, e.g.:

- Corrupt data from hardware malfunctions
- Wind farms contaminations, especially when mixed with precipitation

Specific techniques were developed to address these issues, e.g.:

- Application of global properties to identify corrupt data (figures to the right)
- Targeted QC in pre-defined wind farm areas to mitigate contaminations more effectively



global QC based on intensity and areal coverage



渗

K

员

# Flight Level Hail/Graupel Detection



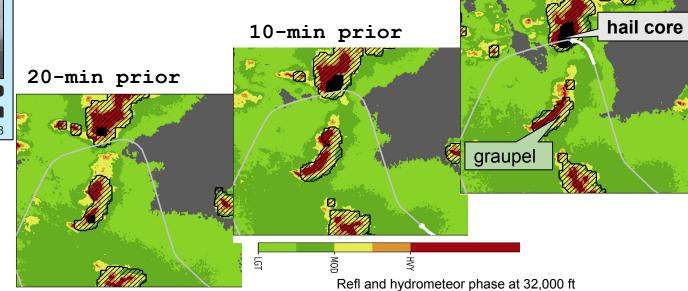


**Hall smashes nose of plane that flew into towering storm**-Washington Post, 5 June 2018

### 3D hail/graupel detection

Dual-pol-based detection of graupel and hail at flight level for improved avoidance of weather hazards

Hail strike!



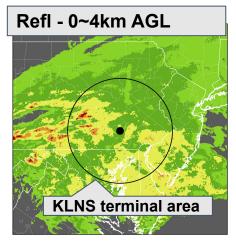
# Low Altitude Freezing Rain/Freezing Drizzle Identification

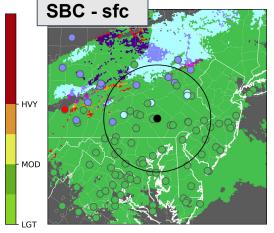


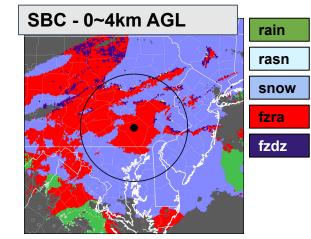
### Terminal-area phase diagnosis

3D microphysics-based phase diagnosis (spectral-bin classifier or "SBC") allows for discrimination between FZRA and FZDZ





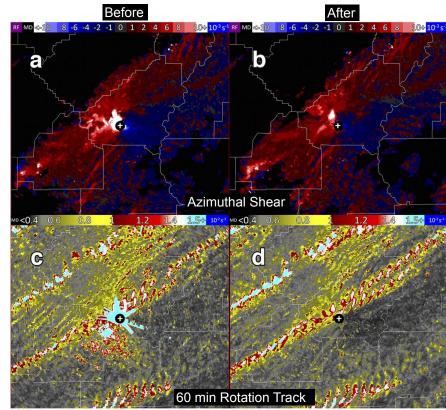




# **Rotation Track Improvements**



- Azimuthal Shear was reengineered
  - Reducing near radar artifacts
  - Spike removal to account for velocity errors
  - Implemented a better linear least squares algorithm
  - Accounts for beam broadening
- Allows for more consistent values across all rotation events



Mahalik et al. 2019 WAF

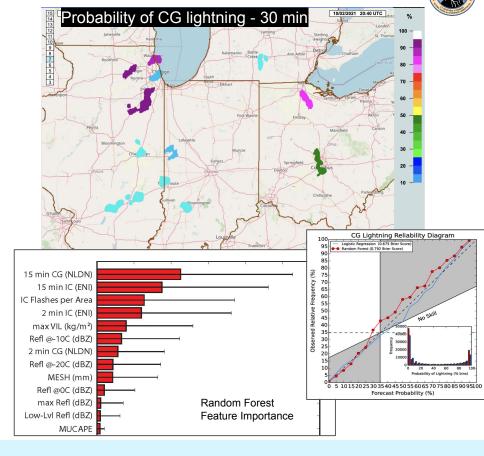


ProbCG: Storm-based Probability of Cloud-to-Ground

(CG) Lightning

Provide guidance on the likelihood of CG lightning activity associated with a storm over the next 30 to 60 minutes

 Machine learning (random forest) used to train a model using inputs from multiple lightning networks, MRMS radar data, and near storm environment information.











K









# **Dual-pol Radar Synthetic QPE**



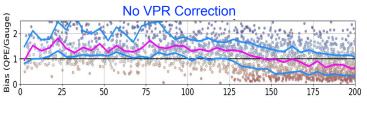
#### Advancements in radar QPE and their impacts

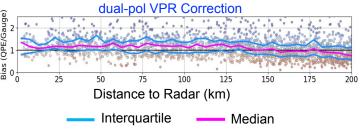
Techniques	Impacts	
Specific attenuation based QPE	Significantly lowered dry biases and uncertainty in heavy to extreme rainfalls	
Dual-pol VPR correction	Reduced range dependent biases and random errors (see Figure to the right)	
Evaporation correction	Improved QPE accuracy in cool season and in semi-arid regions	
Non-standard blockage mitigation	Reduced discontinuities and underestimation in QPE	
Improved precipitation classification	Reduced false convective rain identification in bright band and reduced overestimation errors	

Wang et al. 2019 JHM Cocks et al. 2019 JHM Zhang et al. 2020 JHM

#### Radar QPE/gauge bias ratios vs. range

14 cases of different melting layer heights across CONUS





Hanft et al. 2022 JHM (under internal review)



### **Multi-Sensor QPE**



Seamlessly blend different precipitation information sources via physically-based methodology for optimal coverage and accuracy.

The blending scheme is based on the following information:

- Radar QPE Quality Index (RQI)
- Topography

55.0 — 50.0 —

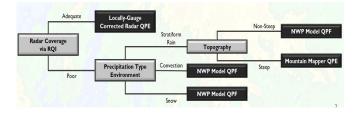
20.0 -

4.0 -

55.0 —

24.0 -20.0 -

- Precipitation Type
- MRMS Locally Gauge-Corrected Radar QPE
- MRMS Mountain Mapper QPE
- Model 1-hr Quantitative Precipitation Forecasts (QPFs)





到

# ž

# 割



KS



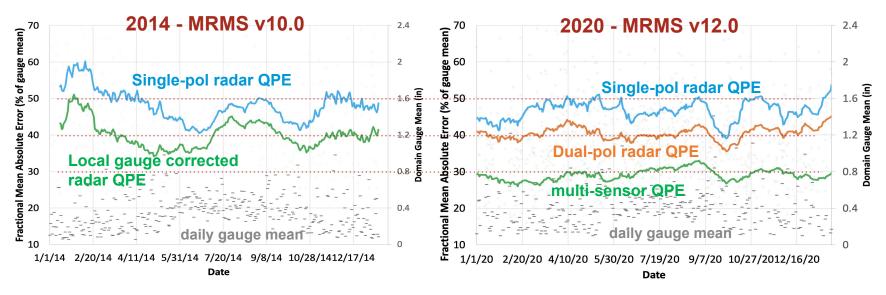




## **MRMS QPE: Advancements Since 2015**



30-day Running Mean of Daily Fractional Mean Absolute Errors of MRMS QPEs (with respect to CoCoRaHS Gauges over CONUS)



#### **Error reductions:**

Dual-pol vs. single-pol radar QPE: ~5-10% Multi-sensor vs. dual-pol radar QPE: ~10-13%











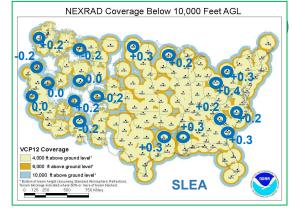


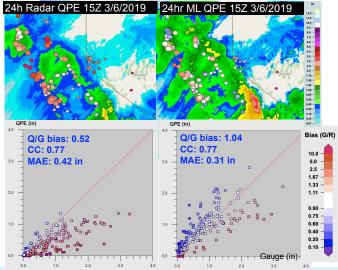




# MRMS Development (2021 and beyond)

- Integration of new data and new radars, e.g.,
  - WSR-88D supplemental low elevation angle (SLEA)
  - Terminal Doppler Weather Radars
  - Radars deployed by local governments
- Divergence Shear
- Transportation safety products:
  - Surface ice accretion and snow accumulations
- Machine Learning QPE and severe weather products
- Probabilistic QPE
- Satellite QPE
- New Multisensor Precipitation Estimator for NWS River Forecast Centers



























# Better forecast/warning tools and techniques **MRMS Cloud Computing**

Anthony Reinhart PhD; NSSL Research Meteorologist; WRDD































# **Cloud Computing at NSSL**

- Leading the way in utilizing cloud computing
- Aided in developing OAR Cloud Strategy
- Scientific advances are dynamic and fast paced
- Decrease risk while increasing innovation
- Embrace transitioning R&D efforts to the cloud
  - Accelerate scientific research
  - Increase collaboration across the weather enterprise
  - Improve the R2X paradigm
- Drive down costs









THE SERVICE SE



### **MRMS Cloud**

Real-time radar processing NSSL Cloud Running full test feasibility study system on AWS Contract approved 2015 2017 2019 2021 2016 2018 2020

Demonstration of MRMS historical runs

30-day initial operational test and V12 transitioned to **NWS from AWS** 





### **MRMS-Cloud**

MRMS system test run in 2020

- MRMS Development system
  - Implemented on AWS January 2021
  - Real-time and 24/7
  - Data availability and quality match both operational and on-prem hardware systems.

 V12.0 and later operational updates come from AWS as they transition to NWS

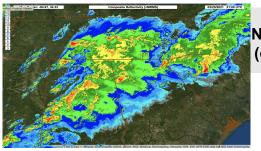








AWS DEV (cloud)









### **MRMS - Cloud accomplishments**

- Transitioned MRMS on to AWS
- Used in the testing and transition of MRMS updates to NWS since 2020
- Developmental version of MRMS running 24/7
  - 99% uptime since January 2021
  - 2 minor hardware failures
- Web display and research tools migrated
- Innovating how NSSL does research
- Support from NWS and OAR partners







#### **MRMS Cloud Future**

- Evolutionary step in computing
- Migration of scientific tools to cloud using best practices
- Continue to reduce barriers to cloud adoption
- Harness cloud native technologies
  - Automated testing and integration of software to accelerate R2X
  - Improve implementation of AI/ML tools



























## Better forecast/warning tools and techniques


### **MRMS** Research-to-Operations Continuing **Success and Evolution**

Heather Grams, PhD; NSSL Research Meteorologist; WRDD















# ž















### MRMS R2O Process: Where we are now



- NSSL team works directly with NWS staff on the operational implementation including on-site training and interactions (pre-covid)
- NSSL maintains a real time MRMS system processing environment nearly identical to the operational environment, in addition to a second real-time system in the AWS Public Cloud
  - Provides a straightforward and cloud-ready research-to-operations integration platform
- Collaborative transition/implementation plan with each major release
  - Schedule detailed tasks and identify roles/responsibilities
  - Communication!
  - User and stakeholder awareness and buy-in















### MRMS R2O Process: Goals and Objectives



**Objective:** Accelerate delivery of latest science and high quality software into operational environments

#### **Deliver the Latest Science**

Integrate and fully leverage all existing and emerging observing systems, datasets, and technology to optimize MRMS performance

#### **Deliver High-Quality Software**

- Work with NWS to plan and schedule R2O release cycles
- Embrace proven industry best practices for software development
- Long-term planning and coordination with operational partners




















### MRMS as an R2O Platform for new Observations



MRMS is ideally positioned to serve as the R2O gateway for new and emerging observing systems.

- Initial successes demonstrated with Canadian radar networks and supplemental radars
- Established processes for ingest, quality control, and optimized merging of widely varying data sources
- Established pathway to model data assimilation and operational agencies





# ž<u>`</u>









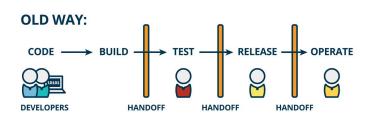


### What are DevOps and DevSecOps?



### **DevOps**

"Development <u>and</u> Operations". Shared collaborative model for system with both sides working continuously to implement improvements. Testing occurs at all phases.



### **DevSecOps**

"DevSecOps stands for Development, Security, and Operations. It's an approach to culture, automation, and platform design that integrates security as a shared responsibility throughout the entire IT lifecycle." - RedHat com

#### **NEW WAY:**



Source: https://tech.gsa.gov/guides/what\_is\_devops/





## \*\*

















## The MRMS R2O Lifecycle: Where we are going



#### Concept Planning

#### **Development**

#### **Implementation**

#### **Operations and Maintenance**

Close coordination with operational stakeholders.

Validating user requirements and needs for updates before development phase

Centralize and standardize software development across all teams

Culture shift for developers to "DevOps"

All development in cloud environment Asynchronous implementation of small updates based on criticality

Paradigm shift for testing/QA to "DevOps"

All testing/validation in cloud environment Frequent, small updates rather than multi-year release cycles

Established process for user feedback, which informs concept planning phase









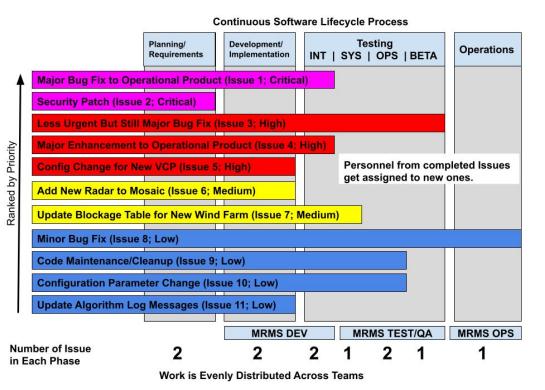






### **Concept for Accelerating Transitions to Operations**





Reviewers Approve Issues at End of Each Phase

Critical Updates can be moved to operations quickly without waiting for a scheduled major release

Status and progress of each update is documented and tracked

List and timeline of changes are transparent to all stakeholders





### R2O Accomplishment(s)



MRMS code has been on-boarded to NWS directly from AWS cloud development system for all releases since Version 12.

MRMS development system has been running in real-time on AWS 24/7 since January 2021 with high availability and reliability.

Funding and support from NOAA to build out cloud-based development environment and change management processes.



# <u>送</u>

# 乽



KS







## The MRMS Development and R2O Teams at NSSL



For MRMS questions: mrms@noaa.gov

For More Information: <a href="https://mrms.nssl.noaa.gov/">https://mrms.nssl.noaa.gov/</a>

MRMS Program Manager: Kenneth Howard (kenneth.howard@noaa.gov) Precip and Hydro Teams -- Jian Zhang, JJ Severe Weather Teams -- Travis Smith, Gourley, Heather Grams, Race Clark, Steve Anthony Reinhart, Kristin Calhoun, Kiel Martinaitis, Steve Cocks, Lin Tang, Micheal Ortega, Thea Sandmael, Brandon Smith, Simpson, Andrew Osborne, Humberto Jake Segall, Adrian Campbell, Rebecca Vergara-Arrieta, Wolfgang Hanft, Jackson Steeves, Claire Satrio Anthony Applied Computing Team -- Jeff Brogden, Karen Cooper, Carrie Langston, Robert **Transportation Team --** Heather Reeves, Andrew Rosenow, Shawn Handler, Daniel Toomey, Brian Kaney, Mike Taylor, Ami Arthur, Nathaniel Indik, Noah LaFon, Brent Tripp, Dana Tobin Kraninger

